



Big Lakes Trail

Sendero de Grandes Lagos



Follow the WHITE DIAMONDS

Siga los DIAMANTES BLANCOS



Length: 3.2 miles

Difficulty: High

Surface: -mostly unpaved

-some steps

Longitud: 3.2 millas

Dificultad: Alto

Superficie: -Mayormente

sin asfaltar

-algunos pasos

Along the way: Palrymple Boathouse Swan Boats







Temple to Music



■ Boat Ramp



Softball Field



Use CAUTION crossing ROADWAYS!

CAUTELA CAMINOS!

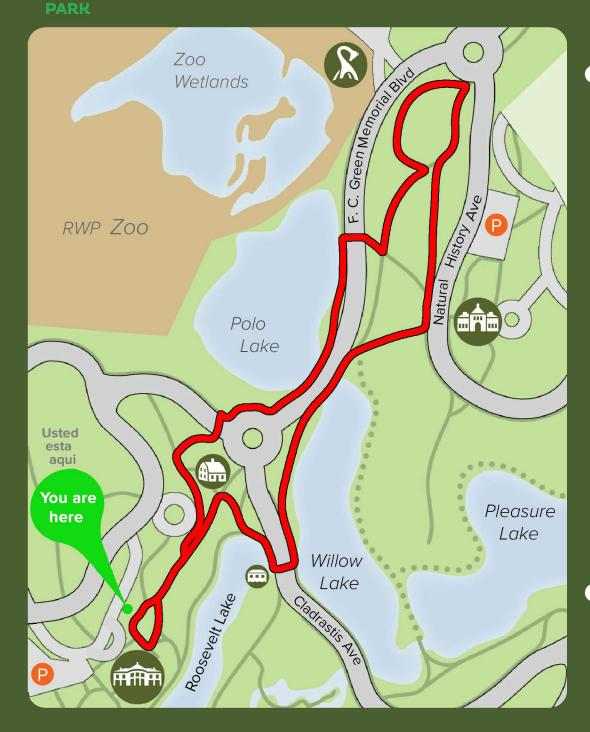


CAUTION! Poison Ivy

PRECAUCION! Hiedra Venenosa



Sendero de Colina-a-Colina



ROGER

Follow the RED DIAMONDS

Siga los DIAMANTES ROJOS

Length: 1 mile Longitud: 1 milla Difficulty: High Dificultad: Alto

Surface: -mostly paved

-some steps

Superficie: -Pavimentado

en su mayor parte -algunos pasos



Along the way: 📆 Museum of Natural History

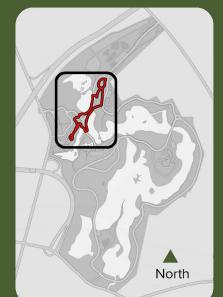




Betsey Williams Cottage Seal House







Use CAUTION crossing ROADWAYS!

Use CAUTELA cruzando CAMINOS!

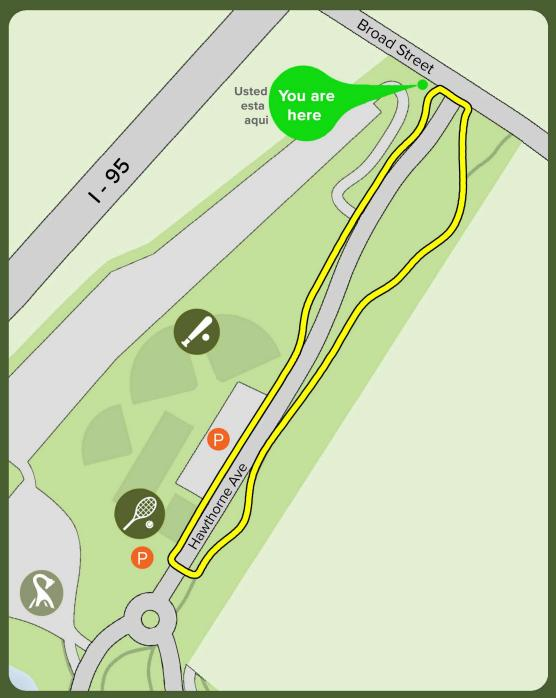


CAUTION! Poison Ivy PRECAUCION! Hiedra Venenosa





Hawthorne Trail



Follow the YELLOW DIAMONDS

Siga los DIAMANTES AMARILLOS

Length: 0.75 mile

Difficulty: Medium

Surface: -paved

-no steps

Longitud: 0.75 milla

Dificultad: Medio

Superficie: -pavimentado

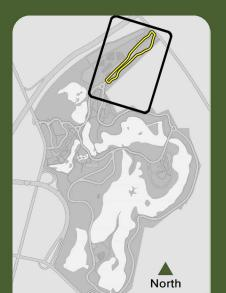
-sin pasos

Along the way: Todd Morsilli Tennis Courts





Tim O'Neil Baseball Fields Haitian Independence Memorial



Use CAUTION crossing ROADWAYS!

Use CAUTELA cruzando CAMINOS!

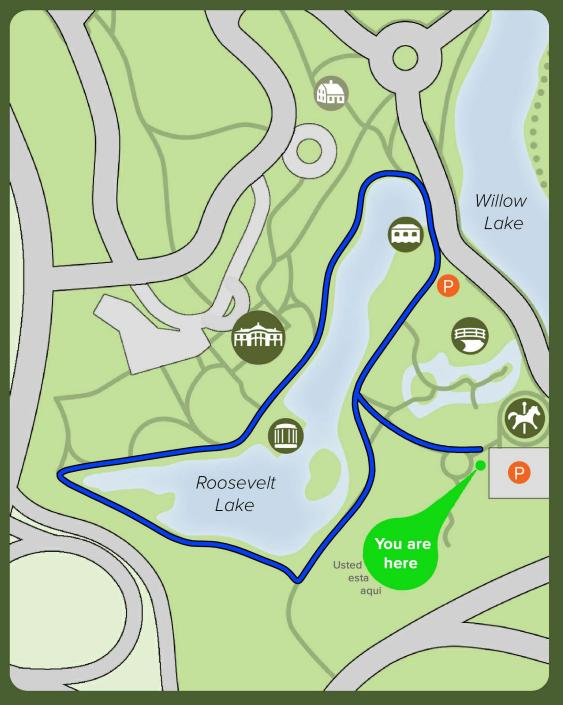


Caution! Poison Ivy

Precaucion! Hiedra Venenosa



Roosevelt Lake Trail



Follow the BLUE DIAMONDS

Siga los DIAMANTES AZULES

Length: 0.57 mile

Difficulty: Medium

Surface: -paved

Longitud: 0.57 milla

Dificultad: Medio

Superficie: -pavimentado

-sin pasos

Along the way:



Japanese Garden



New Wetland IIII Bandstand



-no steps





Casino Seal House



North

Use CAUTELA cruzando CAMINOS!



Caution! Poison Ivy Precaucion! Hiedra Venenosa



Temple View Trail

Sendero de la Vista del Templo



Follow the YELLOW DIAMONDS

Siga los DIAMANTES AMARILLOS



Length: 0.48 mile

(round-trip)

Difficulty: Low

Surface: -unpaved, rocky

-no steps

Longitud: 0.48 milla

(viaje ida y vuelta)

Dificultad: Bajo

Superficie: - sin asfaltar,

rocoso, sin pasos

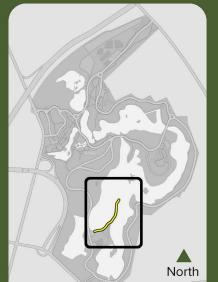
Along the way: 🔀 Boat Ramp





Views of Temple to Music

This trail follows an esker, a long ridge of gravel and sand originally deposited by streams that flowed in sub-glacial ice tunnels.



Use CAUTION crossing ROADWAYS!

Use CAUTELA cruzando CAMINOS!



CAUTION! Poison Ivy **PRECAUCION** Hiedra Venenosa